

Hand-held Displays vs Paper-based Maps: Requirements of Outdoor Users Concerning Survey and Detailed View

Christine Preiwuss & Manfred F. Buchroithner Institute for Cartography, Dresden University of Technology



- Quickly increasing amount of geodata
- Immediate access to information
- "Digitalisation" of everyday life with mobile devices
- Current hype of outdoor activities



Different devices with variable display sizes









http://p4.focus.de/img/gen/7/k/HB7kA9HO_Pxgen_r_Ax354.jpg

http://www.iphone4gen.de/img/iphone4_schwarz.jpg

http://www.androider.de/wp-content/uploads/2010/09/samsung-galaxy-tab.jpg





Are all devices similarly suitable for every outdoor user?













Examination of the cognitive basics:

- Basic principles of the perception process
- Mental models and mental maps
- Map vs navigation depending on the user's intention:

route knowledge – point by point

overview – high-contrast areas

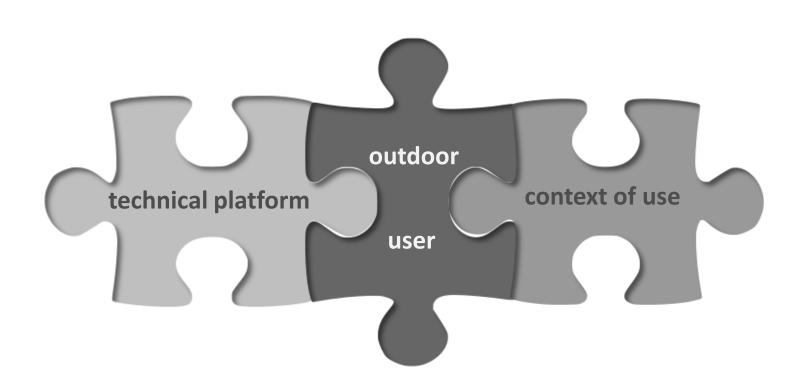
Overview vs detailed view

75ms overview considerably increase the detailed search (Vo & Henderson 2010)

Figure-to-ground phenomenom (Buchroithner & Wälder 2003)





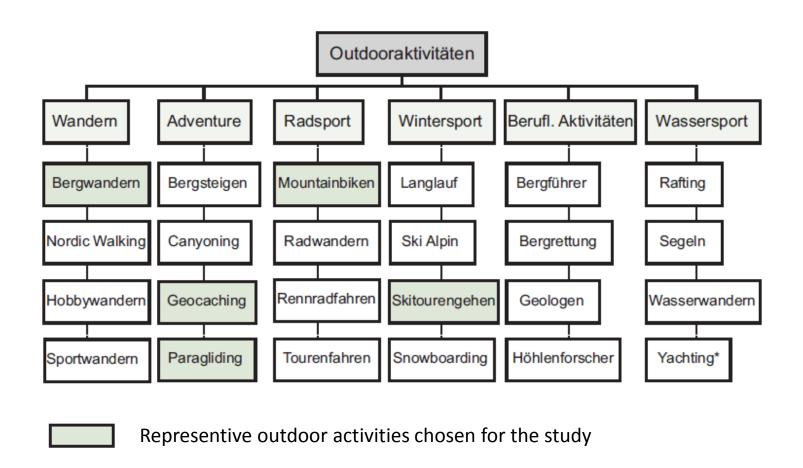




Approach Characterisation of outdoor users

Faculty of Forestry, Geosciences and Hydrosciences Institute for Cartography

Distinction of outdoor activities





Approach Characterisation of outdoor users

| Pësë iption | of user group | | | | | | |
|------------------------------|------------------|-----------------|-------------------|------------------|-----------------|--|--|
| | Mountain hiker | Geo cacher | Paraglider | Mountain biker | Ski mountaineer | | |
| Activities | | | | | | | |
| Route plantie chose | n context | of use for | the dedu | ction of t | he liser | | |
| Orientation | + | + | + | + | + | | |
| Navigatio fequirem | ents + | + | 0 | + | + | | |
| Finding positions | | + | | | | | |
| Tracking + ho applic | ations (w/k | | | a a b it a ma | | | |
| the applic | atique | requirements no | The hap or device | nobile ma | aps | | |
| Watertigh gnesnerally | used+for) | 0 | | + | + | | |
| Weight | low | less relevant | low | less relevant | low | | |
| Overview | + | 0 | + | + | + | | |
| Detailed view | + | + | | 0 | + | | |
| Robustness | + | | + | + | + | | |
| Additional digital services | 0 | 0 | 0 | 0 | 0 | | |
| GPS | 0 | + | 0 | 0 | 0 | | |
| Operation with gloves | 0 | | + | 0 | + | | |
| Period of use | (multi) day trip | day trip | day trip | (multi) day trip | day trip | | |

⁽⁺ common/important o occasional/medium important - irrelevant)



Faculty of Forestry, Geosciences and Hydrosciences Institute for Cartography

Short-dated market, permanently new devices

- ? How can these be made comparable?
- ? Evaluation of individual devices regarding their suitability for certain user groups is **not representative**!
- ! Definition of characteristic **groups of devices** in which current and future devices can be categorised
- ! Classification and characterisation in a **criteria catalogue of the technical platforms**



Faculty of Forestry, Geosciences and Hydrosciences Institute for Cartography

Technical Platforms

1. Outdoor Mobiles









Nokia 3720 classic

Sonim XP3 Quest Sony Ericsson C702 Samsung B2710



Faculty of Forestry, Geosciences and Hydrosciences Institute for Cartography

Technical platforms

2. GPS Devices







Garmin Dakota 20



Lowrance Endura Safari



MyNav 500 Sport



Faculty of Forestry, Geosciences and Hydrosciences Institute for Cartography

Technical platforms

3. Smartphones



Motorola Defy



Apple Iphone4



HTC Desire HD



Samsung Galaxy S 19000



Faculty of Forestry, Geosciences and Hydrosciences Institute for Cartography

Technical platforms

4. Tablets







DELL Streak 5



Apple IPAD 1



Pearl Touchlet XTG



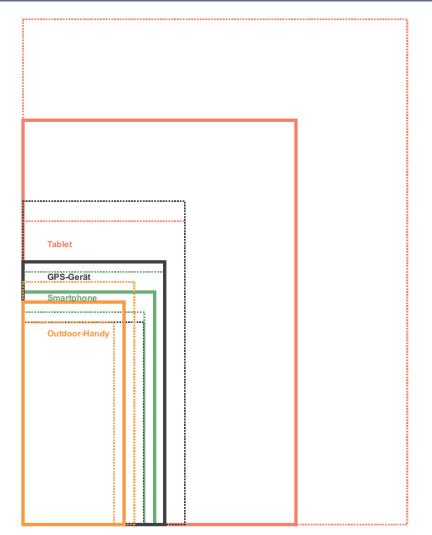
| Cr | iteria | Outdoo | or-mobile | GPS | -device | Smai | rtphone | Та | blet |
|---------------------|-------------|-------------------|---------------|------------------------|--------------------|------------|------------------|-------------|------------|
| Size | width (cm) | | f t he | techi | าเ้าวไ | nlaff | orms | 13,5 | ±5,5 |
| | heigth (cm) | uG ₁ U | 1 4110 | ا ال | II <u>t</u> ai | μιθιζι | | 20 | ±5 |
| Weight | (g) | 132 | ±38 | 226 | ±34 | 141 | ±23 | 450 | ±230 |
| Display Diagonal | (cm) | 5 | ±0,5 | 8 | ±1,5 | 10 | ±1 | 18,5 | ±6 |
| Display size | width (cm) | 3,5 | ±0,5 | 4,5 | ±1 | 5 | ±0,5 | 11 | <u>±</u> 4 |
| | heigth (cm) | 5,5 | ±1 | 6 | ±0,5 | 8,5 | ±1 | 15 | ±5 |
| Resolution | (ppi) | 175 | ±18 | 130 | ±18 | 274 | ±56 | 160 | ±27 |
| Uptime | (h) | 13 | ±6 | 15 | ±5 | 10 | ±4 | 11 | ±5 |
| Operation | | keyboard | | keyboard | (touch) | touch (ke | yboard) | touch (key | /board) |
| Robustness | | rugged | | rugged | | sensitive | | sensitive | |
| Water-tightness | | splash gu | ard | waterprod | f | no | | no | |
| Connectivity | | very good | | usually su | ıfficient | very good | d | (very) goo | d |
| Specifics | | -dust cove | er | -often trar | s-flexive plays | -high reso | olution plays | -large disp | olays |
| | | -often flas | hlights | -barometr altimeter | ic | -electroni | c compass | | |
| | | -rugged d | esign | -electronic | - | | | | |
| | | | | -carrying | device | | | | |



Faculty of Forestry, Geosciences and Hydrosciences Institute for Cartography

Average sizes of the technical platforms including their minima and maxima







Crucial questions:

- 1. How suitable are paper-based and digital maps for the specific outdoor user groups?
- 2. Which technical platforms are suitable for those user groups that benefit from digital maps?

? Complex, multi-criteria decision-making, difficult to assess

! Utility analysis to make criteria comparable



Utility analysis:

- Weighting factors for the importance of the criteria for the 5 outdoor user groups
- 2. **Evaluation scale** for the suitability (degree of fulfillment) of each individual criterion (e.g. robustness, watertightness etc.)
- 3. Factor x degree of fulfillment

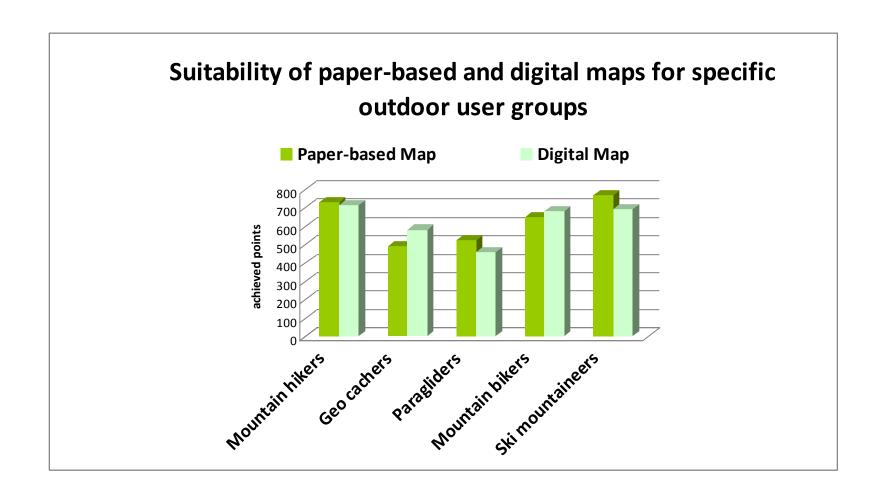
| + | 9 | high |
|---|---|--------|
| 0 | 4 | medium |
| - | 0 | none |

Weighting factors

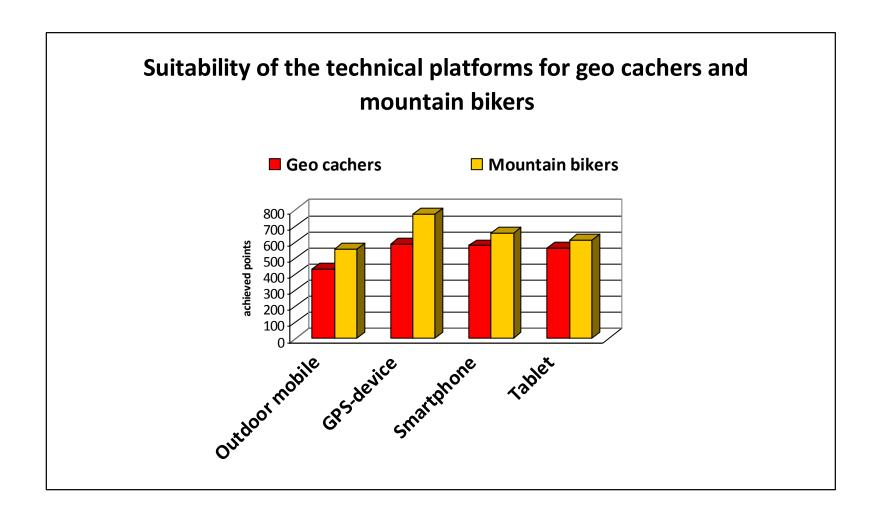
| 9 | very good |
|-----|-----------|
| 6-8 | good |
| 3-5 | suitable |
| 0-2 | bad |

Evaluation scale











Validation and parameterisation of the criteria with:

- Online surveys
- Personal interviews
- Observations

Extension of the criteria catalogue with:

- Future devices (rollable and/or 3D-displays, head-mounted displays)
- Other user groups











Thank you for your attention!

















